

ASX ANNOUNCEMENT

2nd June 2016 **Electronic lodgement**

COMPANY SNAPSHOT

LODESTAR MINERALS LIMITED ABN: 32 127 026 528

CONTACT DETAILS

Bill Clayton, Managing Director +61 8 9423 3200

Registered and Principal Office Level 2, 55 Carrington Street Nedlands, WA 6009

PO Box 985 Nedlands, WA, 6909

info@lodestarminerals.com.au

www.lodestarminerals.com.au

CAPITAL STRUCTURE

Shares on Issue: 386,224,233 (LSR)

Options on Issue: 43,550,127 (unlisted)

ASX: LSR

PROJECTS

Peak Hill – Doolgunna: Camel Hills – gold Neds Creek - gold Marymia – gold Imbin – gold and base metals



New Bedrock Gold Drill Target Identified at Contessa

Highlights

- Strong Induced Polarisation (IP) anomaly in close proximity to supergene gold mineralisation identified at Contessa.
- The IP anomaly extends for a distance of 150m, has a target depth of 150m to 200m and lies below and south-east of Lodestar drilling.
- The anomaly is strongest on the section corresponding with previous ore-grade drill intercepts¹, including
 - LNR546 15m at 3.1g/t gold from 40m
 - LNR656 21m at 3.01g/t gold from 40m and
 - LNR545 10m at 1.2g/t gold from 50m
- An RC program to test the IP anomaly is now a high priority and currently being planned.

West Australian gold explorer Lodestar Minerals Limited (ASX:LSR, "Lodestar" or "the Company") advises that the results of the recently completed detailed aeromagnetic and Induced Polarisation (IP) geophysical surveys at the Contessa gold prospect have now been received and reviewed. Contessa is located on the Company's 100%-owned Ned's Creek project, located 170km north of Meekatharra, Western Australia (Figure 1).

Lodestar completed a gradient array and pole-dipole IP survey at Contessa to assist with targeting bedrock gold mineralisation beneath the extensive supergene gold mineralisation intersected by aircore drilling.

The Contessa gold discovery was made by the Company in 2013. An initial surface sampling program identified a 6km gold and Bi-Mo anomaly overlying granite-greenstone.

 $^{^{1}}$ See Lodestar's ASX announcements dated 18 March 2013 and 4 June 2013.

Aircore drilling over a 700m strike intersected widespread alteration and supergene gold mineralisation, confirming the presence of a large gold system.

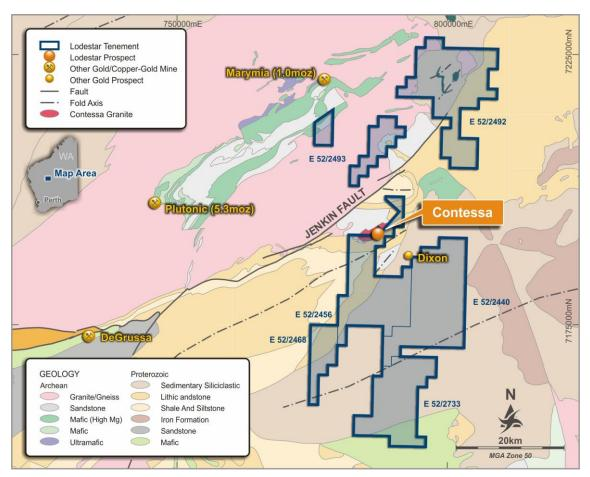


Figure 1 Location plan showing Lodestar's Ned's Creek project tenements and the Contessa prospect.

A later phase of wide-spaced RC drilling, to test for a local source for the supergene gold, intersected widespread alteration surrounding narrow intervals of +1g/t gold associated with disseminated pyrite in the underlying basement. This suggested good potential for more strongly developed bedrock mineralisation in the Contessa area.

The association of disseminated pyrite and gold also indicated that IP geophysics may be a suitable technique for targeting sulphide mineralisation as a bedrock source to the shallower supergene gold mineralisation.

The IP survey was completed across the 3km area of the main supergene gold drill intercepts. The survey has identified a strong chargeability anomaly on 69700N (local grid) below and south east of the line of drilling (see Figures 2 and 3). The closest RC drill hole to the anomaly (LNRC010) intersected widespread, weakly disseminated pyrite mineralisation, thought to represent alteration within an extensive, gold-bearing hydrothermal system. Significant supergene gold mineralisation was characteristic of this drill section and potentially represents a dispersion halo from a nearby bedrock source. The IP anomaly is therefore a priority target for follow up RC drilling.

The IP chargeability anomaly extends over a distance of 150m to the north east of section 69700N, below the depth of Lodestar's current aircore drilling. An initial two hole program of RC drilling to a vertical depth of 200m is being planned to investigate the source of the anomaly on section 69700N.

Lodestar will provide an update on timing of the drill program when planning is complete and a contractor has been engaged.

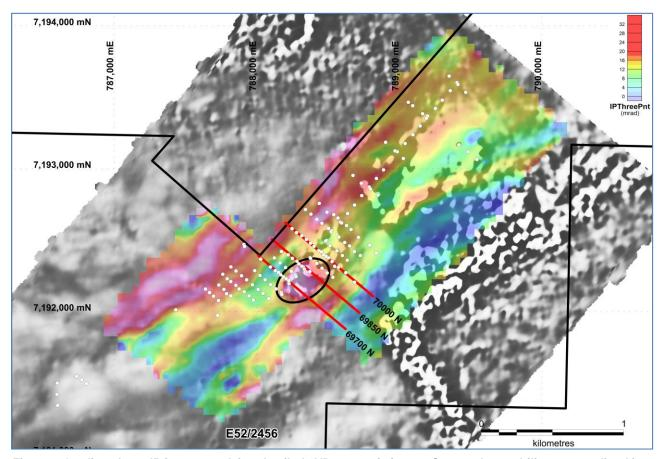


Figure 2 Gradient Array IP image overlying detailed 1VD magnetic image. Strong chargeability zone outlined in black, pole-dipole traverses shown as red lines and drill collars greater than 25m depth shown in white. MGA94 Zone 50

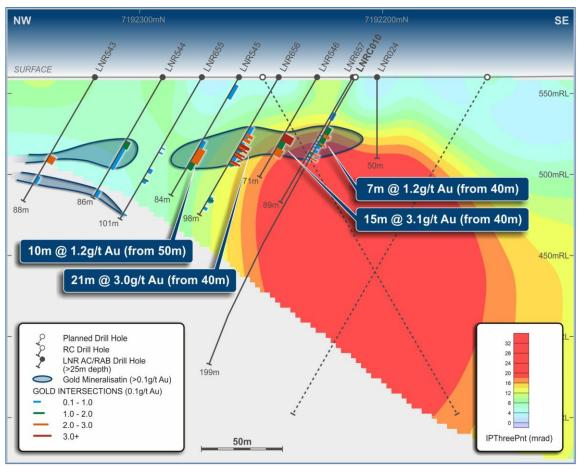


Figure 3 Section 69700N showing modelled IP chargeable target in relation to drilling, planned RC holes shown on section.

Bill Clayton

Managing Director

Media Enquiries:

Michael Vaughan, Fivemark Partners michael.vaughan@fivemark.com.au

m: +61 422 602 720

Competent Person Statement

The information in this report that relates to Exploration Results is based on information compiled by Bill Clayton, Managing Director, who is a Member of the Australasian Institute of Geoscientists and has sufficient experience of relevance to the styles of mineralisation and the types of deposits under consideration, and to the activities undertaken, to qualify as a Competent Person as defined in the 2012 Edition of the Joint Ore Reserves Committee (JORC) Australasian Code for Reporting of Exploration Results, Mineral Resources and Ore Reserves. Mr Clayton consents to the inclusion in this report of the matters based on the information in the form and context in which it appears.

The information in this report that relates to Geophysical Exploration Results is based on information compiled by Mr Barry Bourne, who is employed as a Consultant to the Company through geophysical consultancy Terra Resources Pty Ltd. Mr Bourne is a fellow of the Australian Institute of Geoscientists and a member of the Australian Society of Exploration Geophysicists and has sufficient experience of relevance to the styles of mineralisation and the types of deposits under consideration, and activities undertaken, to qualify as a Competent Person as defined in the 2012 Edition of the Joint Ore reserves Committee (JORC) Australasian Code for Reporting of Exploration Results, Mineral Resources and Ore Reserves. Mr Bourne consents to the inclusion in the report of matters based on information in the form and context in which it appears.

The information in this announcement that relates to previously released exploration results was disclosed under JORC 2012 in the ASX announcement dated 18th March 2013 "LSR Significant Gold Results from Contessa", 4th June 2013 "Significant Gold Discovery at Contessa" and 29th December 2014 "RC Drilling intersects Significant Gold in Alteration Zone". These announcements are available to view on the Lodestar website. The company confirms that it is not aware of any new information or data that materially affects the information included in the original market announcements. The company confirms that the form and context in which the Competent Person's findings are presented have not been materially modified from the original market announcements.

Criteria **JORC Code explanation** Commentary Nature and quality of sampling (e.g. cut 2016, Lodestar Minerals Sampling commissioned Zonge Engineering and Research channels, random chips, or specific specialised techniques Organisation (Australia) Pty Ltd to complete a measurement industry standard ground-based Induced Polarisation (IP) survey appropriate to the minerals under investigation. over a two square kilometre area of the such as down hole gamma sondes, or handheld favourable Archaean geology at its Contessa gold XRF instruments, etc.). These examples should prospect in Western Australia. not be taken as limiting the broad meaning of sampling. The line spacing for the gradient IP survey was 100 metres with receiver dipoles positioned 25 Include reference to measures taken to ensure metres along line. sample representivity and the appropriate calibration of any measurement tools or systems Lines of 50 metre pole-dipole IP data were used subsequently acquired over the resulting anomalies in order to facilitate tighter geophysical Aspects of the determination of mineralisation modelling, and thus better drill targeting of the that are Material to the Public Report. priority anomalies. In cases where 'industry standard' work has At least two readings were acquired at each been done this would be relatively simple (e.g. station in order to ensure data repeatability. 'reverse circulation drilling was used to obtain 1 m samples from which 3 kg was pulverised to Quality assurance and quality control (QA/QC) of produce a 30 g charge for fire assay'). In other the IP data was independently verified by Terra cases more explanation may be required, such Resources in Perth. as where there is coarse gold that has inherent sampling problems. Unusual commodities or mineralisation types (e.g. submarine nodules) may warrant disclosure of detailed information. Drill type (e.g. core, reverse circulation, open-This report does not contain any new drill-related **Drilling** results. hole hammer, rotary air blast, auger, Bangka, techniques sonic, etc.) and details (e.g. core diameter, triple Any drilling referenced in this report has or standard tube, depth of diamond tails, facepreviously been released by the Company in its sampling bit or other type, whether core is announcements of 2013 and 2014. oriented and if so, by what method, etc.) This report does not contain any new drill-related Method of recording and assessing core and **Drill sample** results. chip sample recoveries and results assessed. recovery Any drilling referenced in this report has Measures taken to maximise sample recovery previously been released by the Company in its and ensure representative nature of the announcements of 18 March 2013, 4 June 2013 samples. and 29 December 2014.

> Whether a relationship exists between sample recovery and grade and whether sample bias may have occurred due to preferential loss/gain

of fine/coarse material.

Logging

- Whether core and chip samples have been geologically and geotechnically logged to a level of detail to support appropriate Mineral Resource estimation, mining studies and metallurgical studies.
- Whether logging is qualitative or quantitative in nature. Core (or costean, channel, etc.) photography.
- The total length and percentage of the relevant intersections logged.

This report does not contain any new drill-related results.

Any drilling referenced in this report has previously been released by the Company in its announcements of 18 March 2013, 4 June 2013 and 29 December 2014.

Sub-sampling techniques and sample preparation

- If core, whether cut or sawn and whether quarter, half or all core taken.
- If non-core, whether riffled, tube sampled, rotary split, etc. and whether sampled wet or dry.
- For all sample types, the nature, quality and appropriateness of the sample preparation technique.
- Quality control procedures adopted for all subsampling stages to maximise representivity of samples.
- Measures taken to ensure that the sampling is representative of the in situ material collected, including for instance results for field duplicate/second-half sampling.
- Whether sample sizes are appropriate to the grain size of the material being sampled.

This report does not contain any new drill-related results.

Any drilling referenced in this report has previously been released by the Company in its announcements of 18 March 2013, 4 June 2013 and 29 December 2014.

Quality of assay data and laboratory tests

- The nature, quality and appropriateness of the assaying and laboratory procedures used and whether the technique is considered partial or total.
- For geophysical tools, spectrometers, handheld XRF instruments, etc., the parameters used in determining the analysis including instrument make and model, reading times, calibrations factors applied and their derivation, etc.
- Nature of quality control procedures adopted (e.g. standards, blanks, duplicates, external laboratory checks) and whether acceptable levels of accuracy (i.e. lack of bias) and precision have been established.

 The survey parameters and geophysical equipment used by Zonge for the Induced Polarisation (IP) survey at Contessa gold prospect includes:

Survey Parameters

Configuration: gradient IP and pole-dipole IP in Frequency domain

Survey direction: northwest-southeast

Total number of survey lines: 20 gradient IP 3 pole-dipole IP

Line spacing: 100 metres (gradient IP) 150 metres (pole-dipole IP)

Station interval: 25 metres (gradient IP) 50 metres (pole-dipole IP)

Number of receiver dipoles: 8

Base frequency: 0.125 Hertz

Duty cycle: 100%

Survey Equipment

Transmitter: GGT30

Receiver: GDP322

Sensor: Porous pots

At least two readings were acquired at each station in order to ensure data repeatability.

The IP system is fully calibrated and daily tests were carried out to ensure data quality.

Verification of sampling and assaying

- The verification of significant intersections by either independent or alternative company personnel.
- · The use of twinned holes.
- Documentation of primary data, data entry procedures, data verification, data storage (physical and electronic) protocols.
- Discuss any adjustment to assay data.

 All primary analytical data acquired by Zonge during the IP survey were recorded digitally and sent in electronic format to Terra Resources in Perth for independent quality control and evaluation.

Location of data points

- Accuracy and quality of surveys used to locate drill holes (collar and down-hole surveys), trenches, mine workings and other locations used in Mineral Resource estimation.
- Specification of the grid system used.
- Quality and adequacy of topographic control.
- The data points of Zonge's IP survey were located using standard GPS positioning.

The expected accuracy is +/- 5 metres for easting and northings and 10 metres for elevation coordinates. Elevation values were in AHD.

The grid system used is Map Grid of Australia (MGA) GDA94 Zone 50.

Data spacing and distribution

- Data spacing for reporting of Exploration Results.
- Whether the data spacing and distribution is sufficient to establish the degree of geological and grade continuity appropriate for the Mineral Resource and Ore Reserve estimation procedure(s) and classifications applied.
- Whether sample compositing has been applied.
- The line spacing for the gradient IP survey was 100 metres with receiver dipoles positioned 25 metres along line.

Lines of 50 metre pole-dipole IP data were subsequently acquired over the resulting anomalies in order to facilitate tighter geophysical modelling, and thus better drill targeting of the priority anomalies

Orientation of data in relation to geological structure

- Whether the orientation of sampling achieves unbiased sampling of possible structures and the extent to which this is known, considering the deposit type.
- If the relationship between the drilling orientation and the orientation of key mineralised structures is considered to have introduced a sampling
- This report does not contain any new drill-related results.

The line spacing for the gradient IP survey was 100 metres with receiver dipoles positioned 25 metres along line.

Lines of 50 metre pole-dipole IP data were subsequently acquired over the resulting

	bias, this should be assessed and reported if material.	anomalies. The orientation of the Company's IP survey lines was designed to cross the targeted geology and mineralised structures at right angles in an attempt to minimise the risk of biased or inaccurate sampling.
Sample security	The measures taken to ensure sample security.	The chain of custody is managed by Lodestar Minerals Ltd.
Audits or reviews	The results of any audits or reviews of sampling techniques and data.	 Experienced geophysicists at Terra Resources in Perth independently reviewed all data acquired from the IP survey at Contessa gold prospect.

Criteria	Commentary	
Minoral tonoment and	Contacts is legated on FE2/24EC within Ladgeter's Ned's Creat project. The tenement is sured by	
Mineral tenement and land tenure status	 Contessa is located on E52/2456, within Lodestar's Ned's Creek project. The tenement is owned by Audacious Resources, a wholly-owned subsidiary of Lodestar Minerals and expires on 16/09/2020. The tenement is within the Native Title Claim WC99/46 of the Yugunga-Nya Claim Group. Lodestar has signed a Heritage Agreement with the claimants to carry out mineral exploration on the tenement. 	
Exploration done by other parties	 Exploration commenced at McDonald Well in the late 1960's, WMC explored for Zambian Copper Belt style mineralisation and completed regional geological mapping and sampling, followed by minor percussion drilling. CRA Exploration completed regional mapping and auger sampling, also at McDonald Well. No significant anomalies were identified on the tenements. Minor exploration drilling by Barrick and CRA Exploration east and south of Contessa intersected ultramafic lithologies, confirming the extent of the greenstone sequence in this area. There has been no material exploration by other parties over the Contessa area. 	
Geology	 The geology of the project area comprises the northern margin of the Proterozoic Yerrida Basin. The geology forms two discrete units; Proterozoic sediments of the Yerrida Basin that are prospective for sediment-hosted copper and base metal mineralisation in black shale and carbonate sequences, with evidence of secondary and primary copper mineralisation in the Thaduna district. Archaean basement rocks on the northern margin of the Yerrida Basin. The basement-sediment contact trends east-west and Lodestar's exploration has identified extensive gold anomalism adjacent to this contact. The basement consists of granite and fringing mafic to intermediate and ultramafic rocks that are not widely exposed at surface. The mafic-ultramafic rocks and the adjacent granite host the gold mineralisation and are thought to be Archaean in age and similar to the sequences that host the lode gold deposits in the Plutonic and Baumgarten greenstone belts. 	
Drill hole information	Not Applicable	
Data aggregation methods	Not Applicable.	
Relationship between mineralisation widths and intercept lengths	Not Applicable.	
Diagrams	See Figures 2 and 3.	
Balanced reporting	No drill results to report.	
Other substantive exploration data		
Further Work	Extensive zones of anomalous gold greater than 100ppb (0.1g/t) have been identified in drilling at Contessa. The anomalies remain open at depth and along strike along the granite contact. An IP geophysical survey was completed to target sulphide-associated gold mineralisation in the basement. A chargeable anomaly has been identified in the region of significant supergene gold mineralisation, below and south east of current drilling. Further drilling is planned to test this anomaly.	