20 October 2021



MULTIPLE HIGH PRIORITY DRILL TARGETS IDENTIFIED AT NEPEAN DEEPS

Lodestar Minerals Limited ("LSR" or "Lodestar" or "the Company") is pleased to advise that joint venture partner Auroch Minerals (ASX: AOU) ("Auroch") has today announced that down-hole geophysical surveys have been successfully completed on the first drill-hole NPDD008 in the maiden drill programme into the Nepean Deeps target.

Lodestar holds a 20% interest in the Nepean Nickel Project and Auroch hold the remaining 80% and are operators of the project.

Nepean comprises 13 tenements located 25km south of Coolgardie, Western Australia and contains the historic high-grade Nepean nickel sulphide mine (1970-1987), the second producing nickel mine in Western Australia. Little systematic exploration occurred on the project following the mine closure in 1987, this presents enormous opportunity for new nickel discoveries through systematic exploration and the application of high-powered geophysical surveys.

This announcement has been authorised by the Board.

Contacts

Bill Clayton	Media enquiries
Managing Director info@lodestarminerals.com.au +61 8 9435 3200	Michael Vaughan, Fivemark Partners michael.vaughan@fivemark.com.au +61 422 602 720



About Lodestar

Lodestar Minerals is an active Western Australian gold and base metal explorer with a prospective tenement package spanning 1,560km² at the edge of the Pilbara and Yilgarn Cratons. Lodestar's projects comprise the Nepean Nickel Project, the Earaheedy-Imbin Base Metal Project, The Ned's Creek JV and the Camel Hills, Jubilee Well and Bulong Gold Projects.

Lodestar's primary focus to 2019 was the Ned's Creek Gold Project where it identified syenite intrusion-related gold mineralisation within a craton margin setting and made greenfields gold discoveries at the Contessa, Central Park and Gidgee Flat prospects. The Ned's Creek project is subject to a Farm-In and Joint Venture with Vango Mining Limited whereby Vango are earning a 51% interest by expenditure of \$5M over 3 years.

The Earaheedy-Imbin project represents a significant land holding in the emerging Earaheedy metallogenic province, site of Rumble Resource's recent major Zn-Pb discoveries. The Imbin project is located on the northern margin of the prospective basin and is the site of significant historic copper intersections in drilling and up to 20km of strike of the Zn-Pb mineralised Yelma-Frere unconformity.

Bulong and Jubilee Well are recent acquisitions in highly endowed Eastern Goldfields district, first-pass drill programs are being planned.

Competent Person Statement

The information in this report that relates to Exploration Results is based on information compiled by Bill Clayton, Managing Director, who is a Member of the Australasian Institute of Geoscientists and has sufficient experience of relevance to the styles of mineralisation and the types of deposits under consideration, and to the activities undertaken, to qualify as a Competent Person as defined in the 2012 Edition of the Joint Ore Reserves Committee (JORC) Australasian Code for Reporting of Exploration Results, Mineral Resources and Ore Reserves. Mr Clayton consents to the inclusion in this report of the matters based on the information in the form and context in which it appears.



MULTIPLE HIGH PRIORITY DRILL TARGETS IDENTIFIED AT NEPEAN DEEPS

Highlights

- Down-hole electromagnetics (DHEM) survey completed on the first Nepean Deeps drill-hole NPDD008 has identified three off-hole conductors centred at 540m, 1,025m and 1,230m down-hole
- Down-hole magnetometric resistivity (DHMMR) survey completed on drill-hole NPDD008 also identified one clear off-hole anomaly at 1,230m down-hole
- The DHEM and DHMMR conductors together with the 78m of prospective komatiitic ultramafics intersected over four intervals in NPDD008 provide high priority drill targets with the next drill-hole commencing this week
- Assay and DHEM results from regional RC drilling at Nepean have identified multiple targets for follow-up drill testing

Auroch Minerals Limited (ASX:AOU) (Auroch or the Company) is pleased to announce that down-hole geophysical surveys have been successfully completed on the first drill-hole NPDD008 in the maiden diamond drill programme into the Nepean Deeps target. The drill programme was designed to test for down-plunge extensions to the high-grade nickel sulphide mineralisation below the historic Nepean mine at the Nepean Nickel Project in Western Australia (Auroch Minerals 80%).

The DHEM survey successfully identified three off-hole conductors within a radius of approximately 100–150m from drill-hole NPDD008 that are potentially indicative of well-developed nickel sulphide mineralisation (Figure 1, Table 1).

The uppermost DHEM conductor is centred at 540m down-hole, proximal to the upper ultramafic intersected in NPDD008. This highly prospective drill target is also proximal to the historic Nepean mine workings, and will be the first of the DHEM conductors to be drill tested with the next diamond hole commencing this week.

The central off-hole DHEM conductor is approximately 1,025m down-hole and is located where the original footwall contact of the Nepean mine nickel sulphide mineralisation was projected down-dip, coincident with an area of stronger seismic reflectors, making it a very strong drill target.

The lowermost off-hole DHEM conductor is centred between 1,220–1,240m down-hole and correlates with an ultramafic intersected between 1,210.5-1,233m. A clear DHMMR anomaly has also been defined in this area centred at 1,245-1,255m down-hole, adding further potential to this conductor as a drill target for nickel sulphides.

Auroch Managing Director Aidan Platel commented:

"The high potential for significant nickel sulphide mineralisation at the Nepean Deeps target continues to strengthen. Our maiden drill-hole NPDD008 into the Nepean Deeps target identified 78m of prospective komatiitic ultramafic rocks over four zones, which seemingly correlate to the four zones of ultramafics recognised in the mine stratigraphy in the old Nepean mine.

The DHEM and DHMMR surveys have built on this prospectivity, identifying three anomalous conductors that correlate to the intervals of komatiitic ultramafics. All three conductors have the potential to represent significant well-developed nickel sulphide mineralisation, and hence all three are high-priority drill targets to be tested by our ongoing diamond drill programme.

FOLLOW US

in f



The shallowest of the conductors is in close proximity to the historic mine workings and hence will be the first tested by the next diamond drill-hole into the Nepean Deeps target area, to commence later this week.

The long-awaited results from our second phase of regional exploration drilling at Nepean have also successfully defined several strong drill targets with the potential to host significant nickel sulphide mineralisation, to be tested by the next campaign of regional drilling that is currently being planned.

The enormous prospectivity of the Nepean Project is really beginning to become apparent, and we will continue with our aggressive exploration programmes as we push forward to finding that potential new nickel sulphide discovery! "

Technical Discussion - Nepean Deeps

The upper DHEM conductor is centred at 540m down-hole with a conductance of 2,000-5,250 Siemens, a 60-80m strike and a 120-130m depth extent. The EM plate is modelled steeply dipping to the west-southwest and is proximal to the upper ultramafic intersected from 481-513m.

The central off-hole DHEM conductor is approximately 1,025m down-hole with a conductance of 2,500-3,000 Siemens, a 90m strike and a 100m+ depth extent. This has a flatter interpreted dip (20-50° to the west-southwest) but occurs west of the drill-hole. This conductor is also where the original footwall contact was projected down-dip, and coincides with an area of stronger seismic reflectors, making it a very strong drill target.

The lowermost off-hole DHEM conductor is centred between 1,220–1,240m down-hole with a conductance of 4,000-6,000 Siemens, and correlates with an ultramafic intersected between 1,210.5-1,233m. Interestingly, a flatter dip is interpreted (20-50° to the west-southwest) than the steeper dipping stratigraphy above the pegmatite intrusion.

Furthermore, a clear DHMMR anomaly has been defined in the lower section of NPDD008 centred at 1,245-1,255m down-hole which may be related to the lowermost DHEM anomaly, adding further potential to this conductor as a drill target for nickel sulphides.

Higher up in NPDD008 a broad DHMMR anomaly is apparent between 460-700m down-hole. Further assessment is required as to whether this is a legitimate bedrock conductor or related to background responses.

A technical review of the results from NPDD008 has been completed and follow-up drilling is confirmed to commence later this week. The next drill-hole into the Nepean Deeps target area will be collared approximately 80m west of the NPDD008 collar to test the upper 1A/1B DHEM plates (Figure 1).

Table 1 – Summary of DHEM results from NPDD008

Conductor	Depth downhole	Position	Strike	Depth extent	Conductance	Geometry
		60m east of				Steep to
NPDD008 _1A/1B	540m	drillhole	60-60m	120-130m	2000-5250S	WSW
		75m west of				20-50° to
NPDD008_2A/2B/2C	1025m	drillhole	80-90m	90-100m+	2500-3000S	WSW
	1220-	85m east of				20-50° to
NPDD008_3A/3B/3C	1240m	drillhole	60-70m	60m+	4000-6000S	WSW

in f



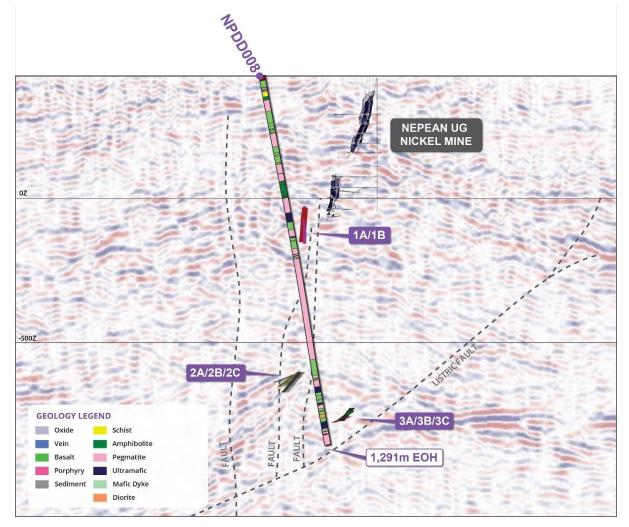


Figure 1 - Cross-section showing diamond hole NPDD008 drilled below the historic Nepean mine workings, showing multiple ultramafic units in dark blue and the modelled plates for the identified off-hole DHEM conductors. Background is the 2D seismic survey section with relevant interpreted structures.

Results - Nepean Regional Exploration

Assay results have been received for 14 out of the 19 reverse circulation (RC) drill-holes completed in the second phase of regional drilling at Nepean, with significant intersections shown in Table 2. Anomalous nickel intersections (>0.3% Ni) were intersected in several RC holes, however further review is being conducted to determine if these are the result of disseminated nickel sulphide mineralisation or oxidisation of the ultramafics, or in some cases, both. Elevated gold (>0.5g/t Au) was intersected in several drill-holes with the best intersections from NPRC068 located 800m southeast of Nepean mine (Figure 2), including 1m @ 14.05g/t Au from 67m and 2m @ 0.85g/t Au from 78m. Both intersections occur in altered basalt, with the first intersection on contact with an ultramafic and the second associated with quartz veining. In addition, there are several samples with >100ppb Au around these two intersections and this target may be followed up with additional drilling.

Elevated PGEs (Platinum Group Elements; >50ppb Pt+Pd) results were also observed in several of the recent regional RC drill-holes. The most significant are shown in Figure 2. NPRC066 intersected 1m @ 903ppb Pt+Pd from 32m which occurs in a weathered ultramafic. In addition, NPRC075 intersected 10m @ 138ppb Pt+Pd from 209m and NPRC076 intersected 3m @ 148ppb Pt+Pd from 235m, with both intersections in a mafic amphibolite 1.5km south-east of the Nepean mine. These are unusually high PGE results for mafics (~9% MgO) and may also be followed-up with additional drilling.







Table 2 - Significant intersections from 14 RC drill-holes in Phase 2 regional drilling at Nepean

Hole ID	From (m)	To (m)	Interval (m)	Significant Intercept	Geology
NPRC063	78	79	1	1m @ 0.63g/t Au	Pegmatite on contact with weathered ultramafic
NPRC064	51	52	1	1m @ 0.34% Ni	Partially oxidised ultramafic
NPRC064	54	55	1	1m @ 0.49% Ni	Partially oxidised ultramafic
NPRC064	147	148	1	1m @ 0.53g/t Au	Pegmatite on contact with ultramafic
NPRC065	17	31	14	14m @ 0.42% Ni	Saprock and saprolite ultramafic
NPRC065	41	46	5	5m @ 0.31% Ni	Saprock ultramafic
NPRC066	32	33	1	1m @ 903ppb Pt+Pd	Lower saprolite ultramafic
NPRC067	28	31	3	3m @ 0.32% Ni	Saprock-fresh ultramafic
NPRC068	67	68	1	1m @ 14.05g/t Au	Basalt on contact with ultramafic, minor veining
NPRC068	78	80	2	2m @ 0.85g/t Au	Quartz veining in altered basalt
NPRC074	56	57	1	1m @ 73ppb Pt+Pd	Aplite and ultramafic
NPRC075	94	95	1	1m @ 87ppb Pt+Pd	Basalt with minor disseminated pyrite
NPRC075	209	219	10	10m @ 138ppb Pt+Pd	Elevated PGEs in mafic amphibolite
NPRC076	78	81	3	3m @ 54ppb Pt+Pd	Komatiitic basalt
NPRC076	86	87	1	1m @ 64ppb Pt+Pd	Mafic amphibolite with quartz veining
NPRC076	235	238	3	3m @ 148ppb Pt+Pd	Elevated PGEs in mafic amphibolite

DHEM surveys have also been completed on all RC holes in the second phase of regional drilling at Nepean, with two new off-hole conductors identified in drill-holes NPRC067 and NPRC069/NPRC070 (Table 3, Figure 2). NPRC067 was drilled approximately 900m southeast of the Nepean mine and the DHEM survey identified a clear moderate strength anomaly of 1,750-2,250 Siemens centred 110-115m down-hole. Prospective ultramafics were intersected between 125-193m down-hole and the plate warrants follow-up drill testing for potential nickel sulphide mineralisation.

DHEM surveys in drill-holes NPRC069 and NPRC070 both identified the same off-hole conductor 2.2km south of the Nepean mine associated with the western ultramafic unit. The anomaly has a low conductance of 250-400 Siemens, but relates to the basal contact of the ultramafic unit intersected in NPRC069 (basal contact 70m) and NPRC070 (basal contact 74m). High-grade and high-tenor matrix nickel sulphides mined at Nepean have low EM conductance and therefore these anomalies require follow-up drill testing for potential nickel sulphide mineralisation.

Table 3 - Regional DHEM conductors from NPRC067, NPRC069 and NPRC070 for follow-up drill testing

Conductor	Depth down-hole	Position	Strike	Depth extent	Conductance	Geometry
NPRC067	100m	Below the drill-hole	100-125m+	25-30m	1750-2250S	60-70° to W
NPRC069	80m	Below and slightly north of drill-hole	75m+	35-45m	250-400S	75-80° to W
NPRC070	100m	Below and slightly south of drill-hole	75-85m+	25-35m	250-400S	70-75° to W



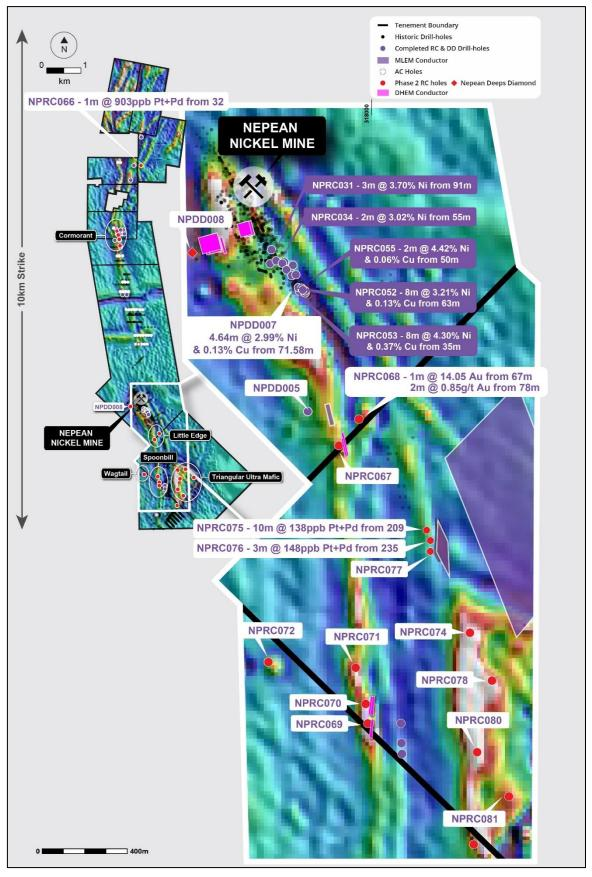


Figure 2 - Plan map of aeromagnetics over the Nepean Nickel Project showing drilling and recent results in relation to DHEM plates and the historic Nepean nickel mine







20th October 2021



This announcement has been authorised by the Board of Directors of the Company.

-END-

For further information visit www.aurochminerals.com or contact:

Aidan Platel

Managing Director

E: aplatel@aurochminerals.com

Competent Persons Statement

The information in this report that relates to Exploration Results is based on information compiled by Mr Matthew McCarthy and represents an accurate representation of the available data. Mr McCarthy (Member of the Australian Institute of Mining and Metallurgy) is the Company's Senior Geological Officer and has sufficient experience that is relevant to the style of mineralisation and type of deposit under consideration and to the activity being undertaken to qualify as a Competent Person as defined in the 2012 Edition of the 'Australasian Code for Reporting of Exploration Results, Mineral Resources and Ore Reserves' ("JORC Code 2012"). Mr McCarthy consents to the disclosure of this information in this report in the form and context in which it appears.

The information in this release that relates to Geophysical Results and Interpretations is based on information compiled by Russell Mortimer, Consultant Geophysicist at Southern Geoscience Consultants. Russell Mortimer is a Member of the Australasian Institute of Geoscientists (AIG) and has sufficient experience which is relevant to the style of mineralisation and type of deposit under consideration and to the activity which he is undertaking to qualify as a Competent Person as defined in the 2012 Edition of the 'Australasian Code for Reporting of Exploration Results, Mineral Resources and Ore Reserves'. Russell Mortimer consents to the inclusion in the release of the matters based on this information in the form and context in which it appears.

Forward-Looking Statements

This document may include forward-looking statements. Forward-looking statements include, but are not limited to, statements concerning Auroch Minerals Limited's planned exploration program and other statements that are not historical facts. When used in this document, the words such as "could," "plan," "estimate," "expect," "intend," "may", "potential", "should," and similar expressions are forward-looking statements. Although Auroch Minerals Limited believes that its expectations reflected in these forward-looking statements are reasonable, such statements involve risks and uncertainties and no assurance can be given that actual results will be consistent with these forward-looking statements.

Table 4 – Collar coordinates for current RC and diamond drill programmes at the Nepean Nickel Project

HOLE ID	EASTING (m)	NORTHING (m)	ELEVATION (m)	DIP	AZIMUTH	FINAL DEPTH (m)
NPRC063	316825	6554957	374	-60	90	91
NPRC064	316677	6555153	370	-60	90	174
NPRC065	316713	6555367	373	-60	90	177
NPRC066	317474	6557352	392	-60	90	198
NPRC067	317845	6549298	426	-60	90	210
NPRC068	317943	6549428	427	-60	90	150
NPRC069	317985	6547932	427	-60	90	150
NPRC070	317973	6548032	423	-60	90	130
NPRC071	317924	6548211	421	-60	90	144
NPRC072	317496	6548239	420	-60	90	150
NPRC073	318749	6548422	428	-60	20	210
NPRC074	318484	6548385	425	-60	90	250
NPRC075	318261	6548903	418	-70	90	252
NPRC076	318266	6548844	424	-70	90	252
NPRC077	318280	6548800	413.3	-70	90	240
NPRC078	318588	6548147	429	-60	90	200
NPRC079	319006	6548175	419	-60	90	180

Auroch Minerals Ltd ABN 91 148 966 545

Suite 10, 38 Colin St, West Perth WA 6005 Phone: +61 8 6383 7817 Fax: +61 8 6245 9853

Email: admin@aurochminerals.com www.aurochminerals.com

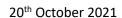














NPRC080	318516	6547799	434	-60	90	200
NPRC081	318674	6547582	424	-60	90	180
NPDD008	317121	6550241	415	-80	60	1291.5

Table 5 – Full table of significant intersections for current RC and diamond drill programmes at the Nepean Nickel Project (min. interval 1m; cut-offs: >0.30% Ni; >0.5g/t Au; >50ppb Pt+Pd)

Hole ID	From (m)	To (m)	Interval (m)	Significant Intercept	Geology
					Pegmatite on contact with weathered
NPRC063	78	79	1	1m @ 0.63g/t Au	ultramafic
NPRC064	51	52	1	1m @ 0.34% Ni	Partially oxidised ultramafic
NPRC064	54	55	1	1m @ 0.49% Ni	Partially oxidised ultramafic
NPRC064	147	148	1	1m @ 0.53g/t Au	Pegmatite on contact with ultramafic
NPRC065	17	31	14	14m @ 0.42% Ni	Saprock and saprolite ultramafic
NPRC065	41	46	5	5m @ 0.31% Ni	Saprock ultramafic
NPRC066	32	33	1	1m @ 903ppb Pt+Pd	Lower saprolite ultramafic
NPRC067	28	31	3	3m @ 0.32% Ni	Saprock-fresh ultramafic
NPRC068	67	68	1	1m @ 14.05g/t Au	Basalt on contact with ultramafic,
IVI IXCOOS	07	00		1111 @ 14.03g/ t Au	minor veining
NPRC068	78	80	2	2m @ 0.85g/t Au	Quartz veining in altered basalt
NPRC069	0	150		NSI	
NPRC070	0	130		NSI	
NPRC071	0	144		NSI	
NPRC072	0	150		NSI	
NPRC073	0	210		NSI	
NPRC074	56	57	1	1m @ 73ppb Pt+Pd	Aplite and ultramafic
NPRC075	94	95	1	1m @ 87ppb Pt+Pd	Basalt with minor disseminated pyrite
NPRC075	209	219	10	10m @ 138ppb Pt+Pd	Elevated PGEs in mafic amphibolite
NPRC076	78	81	3	3m @ 54ppb Pt+Pd	Komatiitic basalt
NPRC076	86	87	1	1m @ 64ppb Pt+Pd	Mafic amphibolite with quartz veining
NPRC076	235	238	3	3m @ 148ppb Pt+Pd	Elevated PGEs in mafic amphibolite
NPRC077	0	240		Awaiting Assays	
NPRC078	0	200		Awaiting Assays	
NPRC079	0	180		Awaiting Assays	
NPRC080	0	200		Awaiting Assays	
NPRC081	0	180		Awaiting Assays	
NPDD008	0	1291.5		Awaiting Assays	

on f







JORC Code, 2012 Edition, Table 1 (Nepean) Section 1: Sampling Techniques and Data

CRITERIA EXPLANATION COMMENTARY

Sampling techniques

- Nature and quality of sampling (eg cut channels, random chips, or specific specialised industry standard measurement tools appropriate to the minerals under investigation, such as down hole gamma sondes, or handheld XRF instruments, etc). These examples should not be taken as limiting the broad meaning of sampling.
- Include reference to measures taken to ensure sample representivity and the appropriate calibration of any measurement tools or systems used.
- Aspects of the determination of mineralisation that are Material to the Public Report. In cases where 'industry standard' work has been done this would be relatively simple (eg 'reverse circulation drilling was used to obtain 1m samples from which 3kg was pulverised to produce a 30g charge for fire assay'). In other cases more explanation may be required, such as where there is coarse gold that has inherent sampling problems. Unusual commodities or mineralisation types (eg submarine nodules) may warrant disclosure of detailed information.

Drilling

Auroch Minerals Limited:

- Nickel mineralisation at Nepean has been sampled from the following drilling techniques:
- Diamond Core half core samples with a maximum of 1.2m and minimum 0.3m length.
- RC drilling 1m samples of pulverised chips, approximately 3kg's is collected in individual calico bags
- Air Core drilling creates single metre sample of drill chips, however samples are composited every 3 metres, with the end of hole sample consisting of a 1m sample.

Historic:

Nickel mineralisation at Nepean has been sampled from Reverse Circulation (RC) 1m chip samples & Diamond core samples.

Air Magnetic Survey: Contractor: UTS

Client: St Francis Mining Ltd

Year: 1996 Aircraft: Fletcher

Instrumentation: Caesium Vapour

Sample Interval: ~5m

Flight Line Spacing: 50 and 100m

Flight Line Direction: 068°-248°, 158°-338°,

090°-270°

Tie Line Spacing: 500m and 1000m Mean Terrain Clearance: 25m Navigation: Differential GPS

DHEM Parameters:

Contractor: **Vortex Geophysics** Configuration: Down-hole EM (DHEM) Tx Loop size: 900x850m, single turn

Transmitter: VTX-100 Receiver: Smartem24 DigiAtlantis Sensor: Station spacing: 1m to 20 m Tx Freq: 0.5 Hz Duty cycle: 50% Current: 95 Amp Stacks:

2-3 repeatable readings Readings:

per station

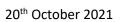
DHMMR Parameters:

Contractor: **Vortex Geophysics**











CRITERIA	EXPLANATION	COMMENTARY		
		Configuration: (DHMMR)	Down-hole	MMR
		Dipole Wire Lengths	: 900m, 850m, 105	0m,
		Transmitter:	VTV 100	
		Receiver:	VTX-100 Smartem24	
		Sensor:	DigiAtlantis	
		Station spacing:	5m to 20 m	
		Tx Freq:	2 Hz	
		Duty cycle:	100%	
		Current:	~3 Amp	
		Stacks:	128	
		Readings:	2-3 repeatable re	adings
		per station	2 3 repeatable re	Laurigs
		A Moving Loop Tr	_	
			survey was comple	ted at
		the Nepean exter		
			e. The MLTEM surv	ey
			April 2021 and was	
		completed late Ju	ine 2021.	
		MLTEM configura	ition:	
		NORDICem24 rec	eiver	
		CSIRO LANDTEM	HT SQUID B-field se	nsor
		ORE_HPTX transr		
		• Loop size – 200x2		
		200m line spacing	-	
		100m station spaSensor offset – si	-	of loop
		centre	illigraill, 200111 east	от юор
		0.5Hz base frequence	ency	
		200A current		
		• ~1msec ramp tim	е	
		Multiple readings		
		MLTEM surveys a practice for definiti representing poter	on of bedrock con	ductors
		sulphide bodies.	iciai iiiiiici diiseu	ussive
		Source: 22,500lb Vik	oroseis Vehicle	
		Line Length: ~6km		
		Total Number of Cha		2)
		Active Receiver Spre		
		Full Receiver Spread		
		Receiver Spacing: 5r		
		Receiver X-line Spac Total Number of Sou		
	<u> </u>	1 TOTAL NUMBER OF SOC	1 0.111(3, 1203	

Auroch Minerals Ltd ABN 91 148 966 545
Suite 10, 38 Colin St, West Perth WA 6005 Phone: +61 8 6383 7817 Fax: +61 8 6245 9853
Email: admin@aurochminerals.com www.aurochminerals.com













CRITERIA	EXPLANATION	COMMENTARY
		Source Point Spacing: 5m Source Skid (distance from each line): 15m Nominal Fold: 300 Max Offset: +/- 1500m
Drilling techniques	Drill type (eg core, reverse circulation, open-hole hammer, rotary air blast, auger, Bangka, sonic, etc) and details (eg core diameter, triple or standard tube, depth of diamond tails, face-sampling bit or other type, whether core is oriented and if so, by what method, etc).	 Auroch Minerals Limited: Diamond Core (DD) drilling results have been referenced in this report. Core is oriented and retrieved via double or triple tube methods. Historic: The project has been held by various companies since the 1960's, with numerous phases Percussion and Diamond drilling completed. In total over 830 drill holes have completed over the Nepean tenure. This is excluding any historic underground drilling Focus drilled 80 RC holes to a maximum depth of 230m 1 Diamond drill hole was drilled by Focus, completed to a maximum depth of 188.5m
Drill sample recovery	 Method of recording and assessing core and chip sample recoveries and results assessed. Measures taken to maximise sample recovery and ensure representative nature of the samples. Whether a relationship exists between sample recovery and grade and whether sample bias may have occurred due to preferential loss/gain of fine/coarse material. 	 Auroch Minerals Limited DD core recovery is measured and recorded by Auroch staff and contractors. No relationship between sample recovery and grade has been yet observed and no sample bias is believed to have occurred. Historic: Sample recovery assessment details not documented by previous operators Focus Minerals. Sample recovery assessment details not documented by historic operators.
Logging	 Whether core and chip samples have been geologically and geotechnically logged to a level of detail to support appropriate Mineral Resource estimation, mining studies and metallurgical studies. Whether logging is qualitative or quantitative in nature. Core (or costean, channel, etc) photography. The total length and percentage of the relevant intersections logged. 	 Auroch Minerals Limited: Drill core is lithologically and structurally logged by Geologists in the field. Drill chips are lithologically logged by Geologists in the field Logging is qualitative, recording rock type and mineral abundance Logging of RC & AC chips is conducted on a 1 metre sample size. Logging of DD core is conducted on lithological boundaries. Historic: Geological logging data collected to date is sufficiently detailed. At this stage detailed geotechnical logging is not required. Geological logging is intrinsically qualitative. Historic drill holes were geologically logged by previous operators and these data are available to Auroch Minerals.

ASX ANNOUNCEMENT

20th October 2021



CRITERIA

sample

Sub-sampling

preparation

techniques and

EXPLANATION

If core, whether cut or sawn and whether quarter, half or all core taken.

- If non-core, whether riffled, tube sampled, rotary split, etc and whether sampled wet
- For all sample types, the nature, quality and appropriateness of the sample preparation technique.
- Quality control procedures adopted for all sub-sampling stages to maximise representivity of samples.
- Measures taken to ensure that the sampling is representative of the in situ material collected, including for instance results for field duplicate/second-half sampling.
- Whether sample sizes are appropriate to the grain size of the material being sampled.

COMMENTARY

Auroch Minerals Limited:

- Diamond core is sawn in half with half used for sampling and the other half retained for future reference.
- 1m RC percussion, sample is split via a cyclone and cone splitter attached to the drill rig to produce a bagged 3kg sample.
- Certified reference material and blank material are inserted every 20 samples as per company QA/QC procedure for both DD & RC.
- Field duplicates collected from the Cyclone and cone splitter are inserted every 60 samples
- No further sub sampling has been conducted
- 3m AC sample composites are scooped from sample piles to create a 3kg bagged
- Certified reference material are inserted every 30 samples as per the company Air Core QA/QC procedure.

Historic:

- 1m RC percussion, maximum 1m length core samples, or as close as reasonable within geological boundaries, are considered appropriate for the style of mineralisation being targeted.
- Historic drill holes were logged at level of detail to ensure sufficient geological understanding to allow representative selection of sample intervals.
- Sampling QA/QC measures taken by previous operator and Focus minerals have not been documented.
- It is assumed that Focus minerals sample sizes were appropriate for the type, style and thickness of mineralisation tested.

Quality of assay data and laboratory tests

- The nature, quality and appropriateness of the assaying and laboratory procedures used and whether the technique is considered partial or total.
- For geophysical tools, spectrometers, handheld XRF instruments, etc, the parameters used in determining the analysis including instrument make and model, reading times, calibrations factors applied and their derivation, etc.
- Nature of quality control procedures adopted (eg standards, blanks, duplicates, external laboratory checks) and whether acceptable levels of accuracy (i.e. lack of bias) and precision have been established.

Auroch Minerals Limited:

- ALS Minerals, multi element analysis method ME-ICP61 utilised for all samples, consisting of multi acid digestion with HF and ICP-AES analysis. Over limit method Ni-OG62H for ore grade Ni consisting of four acid digestion with ICP-AES analysis. PGM-ICP23 fire assay ICP-AES finish method used selectively for samples considered to contain Pt, Pd & Au. All methods are considered suitable for the style of mineralisation targeted.
- Certified Reference Material (CRM's)and quartz blank (Blanks) samples are inserted 1:20 for DD & RC and 1:30 for AC as part of Auroch's QA/QC procedure. Accuracy and performance of CRM's and Blanks are considered after results are received.
- Field duplicates collected from the Cyclone











CRITERIA	EXPLANATION	COMMENTARY
		and cone splitter are inserted every 60 samples
		Historic: Focus Minerals – utilised a AD02 ICP (4 Acid Digest) Ni, Cu & Co analysis performed by ALS. It is assumed that industry standard commercial laboratory instruments were used by ALS to analyse historical drill samples from the Nepean prospect. It is assumed that industry best practice was used by previous operators to ensure acceptable assay data accuracy and precision. Historical QA/QC procedures are not recorded in available documents.
		DUENA Degree de la constant
		DHEM Parameters: Contractor: SGC Niche Acquisition Configuration: Down-hole EM (DHEM) Tx Loop size: 300x300m to 350x450m, single turn Transmitter: TTX2 Receiver: Smartem24 Sensor: DigiAtlantis Station spacing: 2m to 10 m Tx Freq: 0.5 Hz Duty cycle: 50% Current: ~68-75 Amp Stacks: 64 Readings: 2-3 repeatable readings per station • MLTEM Parameters;
		A Moving Loop Transient Electromagnetic (MLTEM) ground survey completed over the Nepean extended mine corridor/sequence. The MLTEM survey commenced late April 2021 and was completed in late June 2021.
		MLTEM configuration:
		NORDICem24 receiver
		CSIRO LANDTEM HT SQUID B-field sensor
		ORE_HPTX transmitter
		• Loop size – 200x200m
		200m line spacing
		100m station spacing









CRITERIA	EXPLANATION	COMMENTARY
		Sensor offset – slingram, 200m east of loop centre
		0.5Hz base frequency
		• 200A current
		• ~1msec ramp time
		Multiple readings at 64 stacks
		MLTEM surveys are an industry standard practice for definition of bedrock conductors representing potential mineralised massive sulphide bodies.
Verification of sampling and assaying	 The verification of significant intersections by either independent or alternative company personnel. The use of twinned holes. Documentation of primary data, data entry procedures, data verification, data storage (physical and electronic) protocols. Discuss any adjustment to assay data. 	 Auroch Minerals Limited: No third party verification has been completed to date Drill holes have not been twinned All primary paper data is held on site, digitised data is held in a managed database off site. No adjustments to assays have occurred. Historic: All historic drilling data including collar coordinates, hole orientation surveys, total depth, sampling intervals and lithological logging were collated from statutory annual reports and historic digital data files and verified by Auroch's Geologists. No indication of drill holes being twinned by previous workers has been observed or documented. It is assumed that industry best practice was used for collection, verification and storage of historic data. No adjustments to assay data were undertaken.
Location of data points	 Accuracy and quality of surveys used to locate drill holes (collar and down-hole surveys), trenches, mine workings and other locations used in Mineral Resource estimation. Specification of the grid system used. Quality and adequacy of topographic control. 	Auroch Minerals Limited: Drill collars were surveyed in GDA94/MGA Zone 51 datum by handheld GPS +-5m accuracy At completion of programme drill collars will be surveyed using a Differential GPS +- 0.1m accuracy. Historic: Drill collars were surveyed in GDA94/MGA Zone 51 datum by Focus Minerals. Hole Series NP07 & NP08 have been resurveyed in the field by Auroch Minerals utilising Differential GPS with accuracy ±0.1m
		I.





CRITERIA	EXPLANATION	COMMENTARY
		Differential GPS was used during flight
Data spacing and distribution	 Data spacing for reporting of Exploration Results. Whether the data spacing and distribution is sufficient to establish the degree of geological and grade continuity appropriate for the Mineral Resource and Ore Reserve estimation procedure(s) and classifications applied. Whether sample compositing has been applied. 	Auroch Minerals Limited: Drill data spacing of historic drill data is sufficient to establish the degree of geological and grade continuity appropriate for this stage of exploration and understanding of mineralisation Historic: Typically sampled in 1-4 metre intervals, skipping intervals of no interest and increasing the frequency of sampling depending on the geology observed in diamond drill core. Drill data spacing of historic drill data is sufficient to establish the degree of geological and grade continuity appropriate for estimating an Inferred Ni Resource.
		Air Magnetic Survey: • Flight-line spacing 50-100m
Orientation of data in relation to geological structure	 Whether the orientation of sampling achieves unbiased sampling of possible structures and the extent to which this is known, considering the deposit type. If the relationship between the drilling orientation and the orientation of key mineralised structures is considered to have introduced a sampling bias, this should be assessed and reported if material. 	 Auroch Minerals Limited: Drill holes azimuth is nominally planned perpendicular to stratigraphic strike Drill hole dip is regarded suitable for subvertical stratigraphy and provides a near true width intersection to minimise orientation bias. Historic: Historical drill holes were oriented, as far as reasonably practical, to intersect the centre of the targeted mineralised zone perpendicular to the interpreted strike orientation of the mineralised zone. The geometry of drill holes relative to the mineralised zones achieves unbiased sampling of this deposit type. No orientation-based sampling bias has been identified.
Sample security	The measures taken to ensure sample security.	 Auroch Minerals Limited: Drill samples are collected in labelled polyweave bags and closed with tight zip ties. Samples are transported within 1-2days of hole completion by field staff directly to ALS laboratories. Diamond core samples are dispatched once all cutting and sampling of drill core is complete. Drill core is maintained in a secure core yard. Historic: It is assumed that due care was taken historically with security of samples during field collection, transport and laboratory analysis.







CRITERIA	EXPLANATION	COMMENTARY
Audits or reviews	The results of any audits or reviews of	No independent audit or review has been
	sampling techniques and data.	undertaken.

Section 2: Reporting of Exploration Results

CRITERIA	eporting of Exploration Re explanation	COMMENTARY
Mineral tenement and land tenure status	 Type, reference name/number, location and ownership including agreements or material issues with third parties such as joint ventures, partnerships, overriding royalties, native title interests, historical sites, wilderness or national park and environmental settings. The security of the tenure held at the time of reporting along with any known impediments to obtaining a licence to operate in the area. 	 The Nepean Nickel Project consists of 2 Mining Leases and 9 prospecting leases. M15/709, M15/1809, P15/5738, P15/5740, P15/5741, P15/5742, P15/5743, P15/5749, P15/5750, P15/5963, P15/5965 All leases are held by Eastern Coolgardie Goldfields Pty Ltd (ECG), a wholly owned subsidiary of Auroch Minerals Ltd. No known royalties exist on the leases. There are no material issues with regard to access. The tenements are in good standing and no known impediments exist.
Exploration done by other parties	 Acknowledgment and appraisal of exploration by other parties. Deposit type, geological setting and style of 	 Exploration drilling has been conducted by the previous lease holders including Metals Exploration NL, Endeavour, St Francis Mining, Anaconda, Spinifex Nickel, Ausminex NL - Consolidated Nickel Pty Ltd. Focus Minerals owned the project between 2007-2020. Data collected by these entities has been reviewed in detail by Auroch. The Nepean Nickel Project is regarded as
Geology	mineralisation.	an Archaean komatiite-hosted nickel sulphide deposit.
Drill hole Information	 A summary of all information material to the understanding of the exploration results including a tabulation of the following information for all Material drill holes: easting and northing of the drill hole collar elevation or RL (Reduced Level – elevation above sea level in metres) of the drill hole collar dip and azimuth of the hole down hole length and interception depth hole length. If the exclusion of this information is justified on the basis that the information is not Material and this exclusion does not detract from the understanding of the report, the Competent Person should clearly explain why this is the case. 	A Drill hole cross-section has been included in this announcement.
Data aggregation methods	 In reporting Exploration Results, weighting averaging techniques, maximum and/or minimum grade truncations (e.g. cutting of high grades) and cut-off grades are usually Material and should be stated. Where aggregate intercepts incorporate short lengths of high grade results and longer 	 Exploration Results have been reported by using the weighted average of each sample result by its corresponding interval length, as is industry standard practice. Grades >0.5% Ni are considered significant for mineralisation purposes. A lower cut-off grade of 0.5% Ni has

Auroch Minerals Ltd ABN 91 148 966 545











CRITERIA	EXPLANATION	COMMENTARY
	lengths of low grade results, the procedure used for such aggregation should be stated and some typical examples of such aggregations should be shown in detail. The assumptions used for any reporting of metal equivalent values should be clearly stated.	previously been used to report exploration results. Top-cuts were deemed not applicable considering the style of Ni mineralisation. • Metal equivalent values have not been used.
Relationship between mineralisation widths and intercept lengths	 These relationships are particularly important in the reporting of Exploration Results. If the geometry of the mineralisation with respect to the drill hole angle is known, its nature should be reported. If it is not known and only the down hole lengths are reported, there should be a clear statement to this effect (e.g. 'down hole length, true width not known'). 	Most drill holes are orthogonal to the orientation of stratigraphy and mineralisation.
Diagrams	Appropriate maps and sections (with scales) and tabulations of intercepts should be included for any significant discovery being reported These should include, but not be limited to a plan view of drill hole collar locations and appropriate sectional views. Where comprehensive reporting of all	Relevant diagrams have been included within the announcement. All results related to mineralisation at
Balanced reporting	Exploration Results is not practicable, representative reporting of both low and high grades and/or widths should be practiced to avoid misleading reporting of Exploration Results.	Nepean have been previously reported in the Significant Intersections table.
Other substantive exploration data	Other exploration data, if meaningful and material, should be reported including (but not limited to): geological observations; geophysical survey results; geochemical survey results; bulk samples – size and method of treatment; metallurgical test results; bulk density, groundwater, geotechnical and rock characteristics; potential deleterious or contaminating substances.	No other substantive data exists.
Further work	 The nature and scale of planned further work (e.g. tests for lateral extensions or depth extensions or large-scale step-out drilling). Diagrams clearly highlighting the areas of possible extensions, including the main geological interpretations and future drilling areas, provided this information is not commercially sensitive. 	 Auroch is currently reviewing all Nepean Nickel Project data to determine where further drilling is warranted. If it is determined that additional drilling is required, the Company will announce such plans in due course. Refer to diagrams in the main body of text.



