

EXPLORATION UPDATE: KANGAROO HILL LITHIUM PROJECT

Highlights

- Phase 1 reverse circulation (RC) drilling programme completed at high priority targets at Kangaroo Hill Lithium Project (KHLP)
- Fourteen drill holes for 3,440m completed all holes successfully reaching design depth
- Programme has successfully intercepted pegmatite lithologies in 12 out of 14 drill holes
- Drilling targeted 2.37% Li₂O outcropping pegmatite and strike extension of previously intercepted 6m @ 1.38% Li₂O from 198m (NPRC084)
- All pegmatite samples have been submitted for assay a target generative geophysical review has commenced.

Auroch Minerals Limited (ASX:AOU) (Auroch or the Company) is pleased to provide an exploration update on work programmes at the Kangaroo Hill Lithium Project (KHLP) in Western Australia (WA) (Auroch Minerals 80%, Lodestar Minerals Ltd 20%).

The phase 1 reverse circulation (RC) exploration programme targeting Lithium–Caesium–Tantalum (LCT) pegmatites at KHLP has now been completed. The programme was the first lithium specific exploration drilling programme conducted by the Company in WA. Commencing in mid–January, the programme tested three high priority LCT pegmatite targets defined by surface geochemistry (2.37% Li₂O peak assay¹) and previous drill hole intercept NPRC084 (6m @ 1.38% Li₂O from 198m²).

A total of fourteen holes were drilled for 3,440m, with drilling depths ranging between 150-270m. Pegmatite lithologies were identified visually in twelve out of the fourteen holes highlighting the success of the Company's field mapping exercise. The majority of drill holes were angled and orientated to the east, however a small number of holes were orientated to the north to better understand the geometry of the pegmatites. Intercepts ranged between one metre and thirty-five metres (down hole) with a number of holes intercepting multiple pegmatite units.

All pegmatite intercepts have now been delivered to the laboratory for assaying, with results expected over the next one to two months. In addition, prospective ultra-mafic to mafic contacts have been sent for assaying to evaluate the nickel sulphide potential. The Company views this area to be underexplored and is seen to be highly prospective for both LCT pegmatites and nickel sulphides. As such, Auroch will continue in its multi commodity focus across the KHLP tenure. Geological modelling is also currently underway and is being utilised to understand the strike potential and geometry of the intercepted pegmatites.

The Company has now commenced a target generative geophysical review of the greater project area. This review will commence with a detailed magnetic litho-structural interpretation of the northern half of the Nepean Nickel Project where it is believed the pegmatites have fractionated to LCT pegmatites. As part of the geophysical review, a ground based seismic and resistivity survey will be trialled to assess the overall effectiveness in defining pegmatite's below cover and at depth. The Company will utilise the phase 1 geological and geochemical drilling data plus the geophysical data to plan an extended targeted Phase 2 exploration drilling programme in the June 2023 quarter.

² Refer to 24 November 2022 ASX Announcement – <u>HIGH GRADE LITHIUM DISCOVERED AT NEPEAN</u>



¹ Refer to 16 January 2023 ASX Announcement – <u>LCT PEGMATITES CONFIRMED AT KANGAROO HILLS</u>



Auroch Technical Director Robin Cox commented:

"The Company has now wrapped up its first drilling programme at the exciting Kangaroo Hill Lithium Project in Western Australia. We are pleased with the geology, having successfully intercepted pegmatites in 12 out of the 14 holes drilled and we now eagerly awaiting the assay results! We have learnt much about the geometry of the pegmatite, however it is clear that further ground work is required to fully evaluate the potential of this project. We have commenced our geophysical review work and it is anticipated the magnetic litho-structural interpretation will assist in targeting pegmatites where there is no surface expression. The culmination of the drill hole assays, lithology and geophysical work will greatly assist the Company in planning a highly targeted second phase of exploration at Kangaroo Hills!"

Auroch Minerals Work Programmes Progress Update:

The Company is pleased to provide the following update on its excellent portfolio of projects, with exciting results and news flow expected over the coming weeks:

• Nevada Lithium Project

- o Maiden drilling programme and geological evaluation *Nearing completion*
- o Planning and permitting of second drilling programme *Underway*
- Saints Nickel Project
 - Scoping Study Nearing Completion
- Kangaroo Hill Lithium Project (KHLP)
 - Target generative geophysical programme *Underway*
 - o Geological modelling Underway
- Nepean Nickel Project
 - Open Pit Scoping Study *In-progress*

This announcement has been authorised by the Board of Directors of the Company.

-END-

For further information visit www.aurochminerals.com or contact:

Robin Cox Mike Edwards

Technical Director Executive Chairman

Competent Persons Statement

The information in this report that relates to Exploration Results is based on and fairly represents information compiled by Mr Robin Cox BSc (E.Geol), a Competent Person, who is a Member of the Australian Institute of Mining and Metallurgy. Mr Cox is the Company's Senior Geological Officer and has sufficient experience that is relevant to the style of mineralisation and type of deposit under consideration and to the activity being undertaken to qualify as a Competent Person as defined in the 2012 Edition of the Australasian Code for Reporting of Exploration Results, Mineral Resources and Ore Reserves. Mr Cox consents to the inclusion in the announcement of the matters based on his information in the form and context in which it appears.

FOLLOW US

in f



Forward-Looking Statements

This document may include forward-looking statements. Forward-looking statements include, but are not limited to, statements concerning Auroch Minerals Limited's planned exploration program and other statements that are not historical facts. When used in this document, the words such as "could," "plan," "estimate," "expect," "intend," "may", "potential", "should," and similar expressions are forward-looking statements. Although Auroch Minerals Limited believes that its expectations reflected in these forward-looking statements are reasonable, such statements involve risks and uncertainties and no assurance can be given that actual results will be consistent with these forward-looking statements.

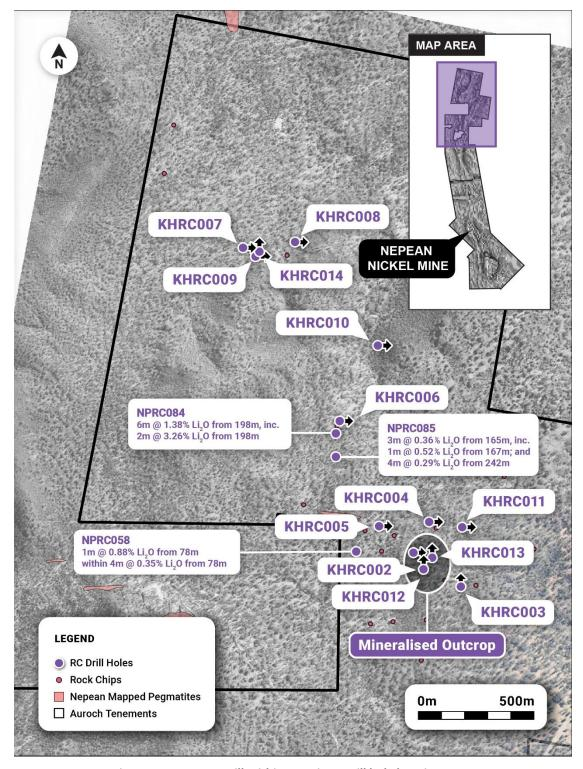


Figure 1 – Kangaroo Hills Lithium Project, Drill hole location map.



Table 1 – Drill hole location table, RC drilling at Kangaroo Hill Lithium Project, project MGA 94 UTM Zone 51

Hole ID	EASTING (m)	NORTHING (m)	RL (m)	Max Depth (m)	Dip (degrees)	Azimuth (degrees)
KHRC001	317744	6558165	409	252	-60	90
KHRC002	317701	6558166	409	252	-60	90
KHRC003	317883	6558041	412	252	-60	25
KHRC004	317750	6558302	408	250	-60	90
KHRC005	317543	6558303	409	252	-60	90
KHRC006	317361	6558759	407	270	-60	90
KHRC007	316944	6559511	432	252	-60	90
KHRC008	317171	6559537	444	250	-60	90
KHRC009	317004	6559476	438	252	-60	90
KHRC010	317525	6559099	417	252	-60	90
KHRC011	317897	6558297	403	252	-60	90
KHRC012	317736	6558123	404	252	-60	90
KHRC013	317744	6558165	409	252	-60	0
KHRC014	317006	6559479	446	150	-60	0







JORC Code, 2012 Edition, Table 1 (Nepean) Section 1: Sampling Techniques and Data

CRITERIA EXPLANATION COMMENTARY

Sampling techniques

- Nature and quality of sampling (eg cut channels, random chips, or specific specialised industry standard measurement tools appropriate to the minerals under investigation, such as down hole gamma sondes, or handheld XRF instruments, etc). These examples should not be taken as limiting the broad meaning of sampling.
- Include reference to measures taken to ensure sample representivity and the appropriate calibration of any measurement tools or systems used.
- Aspects of the determination of mineralisation that are Material to the Public Report. In cases where 'industry standard' work has been done this would be relatively simple (eg 'reverse circulation drilling was used to obtain 1m samples from which 3kg was pulverised to produce a 30g charge for fire assay'). In other cases more explanation may be required, such as where there is coarse gold that has inherent sampling problems. Unusual commodities or mineralisation types (eg submarine nodules) may warrant disclosure of detailed information.

Drilling

Auroch Minerals Limited:

- Nickel and LCT mineralisation at Nepean has been sampled from the following drilling techniques.
- Diamond Core, orientated core, half core samples with a maximum of 1.2m and minimum 0.3m length.
- RC drilling creates 1m samples of pulverised chips, approximately 3kg's is collected in individual calico bags
- Air Core drilling creates single metre sample of drill chips
- Air Core samples are composited every 3 metres, with the end of hole sample consisting of the final 1m sample.
- Rock Chip samples are collected from out crop, sub crop in the field.

Historic:

- Nickel mineralisation at Nepean has been sampled from Reverse Circulation (RC) 1m chip samples & Diamond core samples.
- RC drilling creates 1m samples of pulverised chips, approximately 3kg's is collected in individual calico bags
- No diamond core samples are reported in this announcement.

Air Magnetic Survey: Contractor: UTS

Client: St Francis Mining Ltd

Year: 1996 Aircraft: Fletcher

Instrumentation: Caesium Vapour

Sample Interval: ~5m

Flight Line Spacing: 50 and 100m

Flight Line Direction: 068°-248°, 158°-338°,

090°-270°

Tie Line Spacing: 500m and 1000m Mean Terrain Clearance: 25m Navigation: Differential GPS

DHEM Parameters:

Contractor: SGC Niche Acquisition
Configuration: Down-hole EM (DHEM)
Tx Loop size: 300x300m to 350x450m,

single turn

Transmitter: TTX2
Receiver: Smartem24
Sensor: DigiAtlantis
Station spacing: 2m to 10 m
Tx Freq: 0.5 Hz









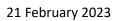
	Duty cycle: 50% Current: ~68-75 Amp Stacks: 64 Readings: 2-3 repeatable readings per station • A Moving Loop Transient Electromagnetic (MLTEM) ground survey was completed at the Nepean extended mine corridor/sequence. The MLTEM survey commenced late April 2021 and was completed late June 2021.
	(MLTEM) ground survey was completed at the Nepean extended mine corridor/sequence. The MLTEM survey commenced late April 2021 and was
	completed late Julie 2021.
	MLTEM configuration:
	NORDICem24 receiver
	CSIRO LANDTEM HT SQUID B-field sensor
	ORE_HPTX transmitter
	• Loop size – 200x200m
	200m line spacing
	100m station spacing Consequent of least a linear and a control least at least
	Sensor offset – slingram, 200m east of loop centre
	0.5Hz base frequency
	• 200A current
	• ~1msec ramp time
	Multiple readings at 64 stacks
	MLTEM surveys are an industry standard practice for definition of bedrock conductors representing potential mineralised massive sulphide bodies.
• Drilling techniques • Drill type (eg core, reverse circulation, open-hole hammer, rotary air blast, auger, Bangka, sonic, etc) and details (eg core diameter, triple or standard tube, depth of diamond tails, face- sampling bit or other type, whether core is oriented and if so, by what method, etc).	 Auroch Minerals Limited: Diamond Core (DD) drilling results have been referenced in this report. Core is oriented and retrieved via double or triple tube methods. Reverse Circulation (RC) drilling was conducted on all reported results in this announcement Air Core (AC) drilling results have been reported in this announcement. Historic: Drilling by previous holders Focus Minerals is reported. The project has been held by various companies since the 1960's, with numerous phases Percussion and Diamond drilling completed. In total 830 drill holes

Auroch Minerals Ltd ABN 91 148 966 545 Suite 10, 38 Colin St, West Perth WA 6005 Phone: +61 8 6383 7817 Fax: +61 8 6245 9853 Email: info@aurochminerals.com www.aurochminerals.com











CRITERIA	EXPLANATION	COMMENTARY
Drill sample recovery	 Method of recording and assessing core and chip sample recoveries and results assessed. Measures taken to maximise sample recovery and ensure representative nature of the samples. Whether a relationship exists between sample recovery and grade and whether sample bias may have occurred due to preferential loss/gain of fine/coarse 	have completed over the Nepean tenure. This is excluding any historic underground drilling Focus drilled 80 RC holes to a maximum depth of 230m, 1 Diamond drill hole was drilled by Focus, completed to a maximum depth of 188.5m Auroch Minerals Limited DD core recovery is measured and recorded by Auroch staff and contractors. Sample recovery is noted in the field for each individual sample. Sample is collected via a cyclone and cone splitter attached to the drill rig, which is considered standard for RC sampling. Air Core samples are collected via a onboard cyclone. Sample recovery is
	material.	recorded. No relationship between sample recovery and grade has been yet observed and no sample bias is believed to have occurred. Historic: Sample recovery assessment details not documented by previous operators Focus Minerals. Sample recovery assessment details not documented by historic operators.
Logging	 Whether core and chip samples have been geologically and geotechnically logged to a level of detail to support appropriate Mineral Resource estimation, mining studies and metallurgical studies. Whether logging is qualitative or quantitative in nature. Core (or costean, channel, etc) photography. The total length and percentage of the relevant intersections logged. 	 Auroch Minerals Limited: Drill core is lithologically and structurally logged by Geologists in the field. Drill chips are lithologically logged by Geologists in the field Logging is qualitative, recording rock type and mineral abundance Logging of RC & AC chips is conducted on a 1 metre sample size. Logging of DD core is conducted on lithological boundaries. Historic: Geological logging data collected to date is
		 Geological logging data collected to date is sufficiently detailed. At this stage detailed geotechnical logging is not required. Geological logging is intrinsically qualitative. Historic drill holes were geologically logged by previous operators and these data are available to Auroch Minerals.

on (

ASX ANNOUNCEMENT

21 February 2023



CRITERIA

sample

Sub-sampling

preparation

techniques and

EXPLANATION

If core, whether cut or sawn and whether quarter, half or all core taken.

- If non-core, whether riffled, tube sampled, rotary split, etc and whether sampled wet
- For all sample types, the nature, quality and appropriateness of the sample preparation technique.
- Quality control procedures adopted for all sub-sampling stages to maximise representivity of samples.
- Measures taken to ensure that the sampling is representative of the in situ material collected, including for instance results for field duplicate/second-half sampling.
- Whether sample sizes are appropriate to the grain size of the material being sampled.

COMMENTARY

Auroch Minerals Limited:

- Diamond core is sawn in half with half used for sampling and the other half retained for future reference.
- 1m RC percussion, sample is split via a cyclone and cone splitter attached to the drill rig to produce a bagged 3kg sample.
- Certified reference material and blank material are inserted every 20 samples as per company QA/QC procedure for both DD & RC.
- Field duplicates collected from the Cyclone and cone splitter are inserted every 60 samples
- No further sub sampling has been conducted
- 3m AC sample composites are scooped from sample piles to create a 3kg bagged
- Certified reference material are inserted every 30 samples as per the company Air Core Qa/Qc procedure.

Historic:

- · 1m RC percussion, maximum 1m length core samples, or as close as reasonable within geological boundaries, are considered appropriate for the style of mineralisation being targeted.
- Historic drill holes were logged at level of detail to ensure sufficient geological understanding to allow representative selection of sample intervals.
- Sampling QA/QC measures taken by previous operator and Focus minerals have not been documented.
- It is assumed that Focus minerals sample sizes were appropriate for the type, style and thickness of mineralisation tested.

Quality of assay data and laboratory tests

- The nature, quality and appropriateness of the assaying and laboratory procedures used and whether the technique is considered partial or total.
- For geophysical tools, spectrometers, handheld XRF instruments, etc, the parameters used in determining the analysis including instrument make and model, reading times, calibrations factors applied and their derivation, etc.
- Nature of quality control procedures adopted (eg standards, blanks, duplicates, external laboratory checks) and whether acceptable levels of accuracy (i.e. lack of bias) and precision have been established.

Auroch Minerals Limited:

- ALS Minerals, multi element analysis method ME-ICP61 utilised for all samples, consisting of multi acid digestion with HF and ICP-AES analysis. Over limit method Ni-OG62H for ore grade Ni consisting of four acid digestion with ICP-AES analysis. PGM-ICP23 fire assay ICP-AES finish method used selectively for samples considered to contain Pt, Pd & Au. All methods are considered suitable for the style of mineralisation targeted.
- Certified Reference Material (CRM's)and quartz blank (Blanks) samples are inserted 1:20 for DD & RC and 1:30 for AC as part of Auroch's QA/QC procedure. Accuracy and performance of CRM's and Blanks are considered after results are received.
- Field duplicates collected from the Cyclone









CRITERIA	EXPLANATION	COMMENTARY
CRITERIA	EXPLANATION	and cone splitter are inserted every 60 samples Rock Chip samples and RC pulps for Lithium Investigation have been fused with Na2O2 and digested in hydrochloric acid, the solution is analysed by ICP by Nagrom Mineral Processors ICP004&ICP005 & ALS Minerals Laboratories ME-MS81 ICP-AES, ME-MS91. The method is considered a whole rock analysis. A stoichiometric conversion of Li to Li ₂ O is applied consisting of a factor 2.153. Historic: Focus Minerals – Utilise a AD02 ICP (4 Acid Digest) Ni, Cu & Co analysis performed by ALS. It is assumed that industry standard commercial laboratory instruments were used by ALS to analyse historical drill samples from the Nepean prospect. It is assumed that industry best practice was used by previous operators to ensure acceptable assay data accuracy and precision. Historical QA/QC procedures are not recorded in available documents. DHEM Parameters: Contractor: SGC Niche Acquisition Configuration: Down-hole EM (DHEM) Tx Loop size: 300x300m to 350x450m, single turn Transmitter: TTX2 Receiver: Smartem24 Sensor: DigiAtlantis Station spacing: 2m to 10 m Tx Freq: 0.5 Hz Duty cycle: 50% Current: ~68-75 Amp Stacks: 64 Readings: 2-3 repeatable readings per station MLTEM Parameters; A Moving Loop Transient Electromagnetic
		 A Moving Loop Transient Electromagnetic (MLTEM) ground survey completed over the Nepean extended mine corridor/sequence. The MLTEM survey commenced late April 2021 and was completed in late June 2021.
		MLTEM configuration: • NORDICem24 receiver









CRITERIA	EXPLANATION	COMMENTARY
		CSIRO LANDTEM HT SQUID B-field sensor
		ORE_HPTX transmitter
		• Loop size – 200x200m
		200m line spacing
		100m station spacing
		Sensor offset – slingram, 200m east of loop centre
		0.5Hz base frequency
		200A current
		• ~1msec ramp time
		Multiple readings at 64 stacks
		MLTEM surveys are an industry standard practice for definition of bedrock conductors representing potential mineralised massive sulphide bodies.
Verification of sampling and assaying	 The verification of significant intersections by either independent or alternative company personnel. The use of twinned holes. Documentation of primary data, data entry procedures, data verification, data storage (physical and electronic) protocols. Discuss any adjustment to assay data. 	 Auroch Minerals Limited: No third party verification has been completed to date Drill holes have not been twinned All primary paper data is held on site, digitised data is held in a managed database off site. No adjustments to assays have occurred. Historic: All historic drilling data including collar coordinates, hole orientation surveys, total depth, sampling intervals and lithological logging were collated from statutory annual reports and historic digital data files and verified by Auroch's Geologists. No indication of drill holes being twinned by previous workers has been observed or documented. It is assumed that industry best practice was used for collection, verification and storage of historic data. No adjustments to assay data were undertaken.
Location of data points	 Accuracy and quality of surveys used to locate drill holes (collar and down-hole surveys), trenches, mine workings and other locations used in Mineral Resource estimation. Specification of the grid system used. Quality and adequacy of topographic control. 	Auroch Minerals Limited: Drill collars were surveyed in GDA94/MGA Zone 51 datum by handheld GPS +-5m accuracy At completion of programme drill collars will be surveyed using a Differential GPS +- 0.1m accuracy. Rock Chip samples are recoded with
Auroch Minerals Ltd ARN	01 148 066 545	handheld GPS.

FOLLOW US

in f





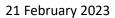
CRITERIA	EXPLANATION	COMMENTARY
		Historic: Drill collars were surveyed in GDA94/MGA Zone 51 datum by Focus Minerals. Hole Series NP07 & NP08 have been resurveyed in the field by Auroch Minerals utilising Differential GPS with accuracy ±0.1m
		Air Magnetic Survey: • Differential GPS was used during flight survey
Data spacing and distribution	 Data spacing for reporting of Exploration Results. Whether the data spacing and distribution is sufficient to establish the degree of geological and grade continuity appropriate for the Mineral Resource and Ore Reserve estimation procedure(s) and classifications applied. Whether sample compositing has been applied. 	 Auroch Minerals Limited: Drill data spacing of historic drill data is sufficient to establish the degree of geological and grade continuity appropriate for this stage of exploration and understanding of mineralisation Historic: Typically sampled in 1-4 metre intervals, skipping intervals of no interest and increasing the frequency of sampling depending on the geology observed in diamond drill core. Drill data spacing of historic drill data is sufficient to establish the degree of geological and grade continuity appropriate for estimating an Inferred Ni Resource.
Orientation of data in relation to geological structure	 Whether the orientation of sampling achieves unbiased sampling of possible structures and the extent to which this is known, considering the deposit type. If the relationship between the drilling orientation and the orientation of key mineralised structures is considered to have introduced a sampling bias, this should be assessed and reported if material. 	 Air Magnetic Survey: Flight-line spacing 50-100m Auroch Minerals Limited: Drill holes azimuth is perpendicular to stratigraphic strike Drill hole dip is regarded suitable for subvertical stratigraphy and provides a near too true width intersection to minimise orientation bias. Historic:
Sample security	The measures taken to ensure sample security.	Auroch Minerals Limited: Drill samples are collected in labelled polyweave bags and closed with tight zip ties. Samples are transported within 1-2days of hole completion by field staff directly to ALS laboratories.

Auroch Minerals Ltd ABN 91 148 966 545











CRITERIA	EXPLANATION	COMMENTARY
		Diamond core samples are dispatched once all cutting and sampling of drill core is complete. Drill core is maintained in a secure core yard. Historic: It is assumed that due care was taken historically with security of samples during field collection, transport and laboratory analysis.
Audits or reviews	The results of any audits or reviews of sampling techniques and data.	No independent audit or review has been undertaken.

Section 2: Reporting of Exploration Results

CRITERIA	EXPLANATION	COMMENTARY
Mineral tenement and land tenure status	 Type, reference name/number, location and ownership including agreements or material issues with third parties such as joint ventures, partnerships, overriding royalties, native title interests, historical sites, wilderness or national park and environmental settings. The security of the tenure held at the time of reporting along with any known impediments to obtaining a licence to operate in the area. 	 The Nepean Nickel Project consists of 2 Mining Leases and 11 prospecting leases. M15/709, M15/1809, P15/5738, P15/5740, P15/5741, P15/5742, P15/5743, P15/5749, P15/5750, P15/5963, P15/5965 All leases are held by Eastern Coolgardie Goldfields Pty Ltd (ECG), a wholly owned, subsidiary of Auroch Minerals Ltd. No known royalties exist on the leases. There are no material issues with regard to access. The tenement is in good standing and no known impediments exist.
Exploration done by other parties	Acknowledgment and appraisal of exploration by other parties.	 Significant exploration drilling has been conducted by the previous lease holders, Metals Exploration NL, Endeavour, St Francis Mining, Anaconda, Spinifex Nickel, Ausminex NL - Consolidated Nickel Pty Ltd. Focus Minerals owned the project between 2007-2020. Data collected by these entities has been reviewed in detail by Auroch.
Geology	Deposit type, geological setting and style of mineralisation.	 The Nepean Nickel Project is regarded as an Archaean komatiite-hosted nickel sulphide deposit.
Drill hole Information	A summary of all information material to the understanding of the exploration results including a tabulation of the following information for all Material drill holes:	A Drill hole location table has been included in this announcement.

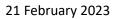
Auroch Minerals Ltd ABN 91 148 966 545
Suite 10, 38 Colin St, West Perth WA 6005 Phone: +61 8 6383 7817 Fax: +61 8 6245 9853
Email: info@aurochminerals.com www.aurochminerals.com













CRITERIA	EXPLANATION	COMMENTARY
	Competent Person should clearly explain	
	why this is the case.	
Data aggregation methods	 In reporting Exploration Results, weighting averaging techniques, maximum and/or minimum grade truncations (eg cutting of high grades) and cut-off grades are usually Material and should be stated. Where aggregate intercepts incorporate short lengths of high grade results and longer lengths of low grade results, the procedure used for such aggregation should be stated and some typical examples of such aggregations should be shown in detail. The assumptions used for any reporting of metal equivalent values should be clearly stated. 	 Exploration Results were reported by using the weighted average of each sample result by its corresponding interval length, as is industry standard practice. Grades >0.5% Ni are considered significant for mineralisation purposes. A lower cut-off grade of 0.5% Ni has been used to report the Exploration results. Topcuts were deemed not applicable considering the style of Ni mineralisation. Metal equivalent values have not been used.
Relationship between	These relationships are particularly	Most drill holes were angled to the West so
mineralisation widths and intercept lengths	 important in the reporting of Exploration Results. If the geometry of the mineralisation with respect to the drill hole angle is known, its nature should be reported. If it is not known and only the down hole 	that intersections are orthogonal to the orientation of mineralisation.
	lengths are reported, there should be a clear	
	statement to this effect (eg 'down hole length, true width not known').	
Diagrams	Appropriate maps and sections (with scales) and tabulations of intercepts should be included for any significant discovery being reported These should include, but not be limited to a plan view of drill hole collar locations and appropriate sectional views.	Relevant diagrams have been included within the announcement.
Balanced reporting	Where comprehensive reporting of all Exploration Results is not practicable, representative reporting of both low and high grades and/or widths should be practiced to avoid misleading reporting of Exploration Results.	All results related to mineralisation at Nepean have been reported in the Significant Intercepts Table.
Other substantive exploration data	Other exploration data, if meaningful and material, should be reported including (but not limited to): geological observations; geophysical survey results; geochemical survey results; bulk samples – size and method of treatment; metallurgical test results; bulk density, groundwater, geotechnical and rock characteristics; potential deleterious or contaminating substances.	No other substantive data exists.
Further work	 The nature and scale of planned further work (eg tests for lateral extensions or depth extensions or large-scale step-out drilling). Diagrams clearly highlighting the areas of possible extensions, including the main geological interpretations and future drilling areas, provided this information is not commercially sensitive. 	 Auroch is currently reviewing all Nepean Nickel Project data to determine if further drilling is warranted. If it is determined that additional drilling is required, the Company will announce such plans in due course. Refer to diagrams in the main body of text.

Auroch Minerals Ltd ABN 91 148 966 545 Suite 10, 38 Colin St, West Perth WA 6005 Phone: +61 8 6383 7817 Fax: +61 8 6245 9853





